



Adult Adélie penguin.



here are many, many reasons to want to visit Antarctica: the dashing history of the Heroic Age of Exploration; the penguins; the majestic bergs and glaciers; the breathtaking mountains surging 9,000 feet straight up from the sea; the ability to see for hundreds of miles through dust-free air; or the profound absence of anything man-made.

Antarctica is a place of extraordinary natural beauty that calls to many travelers. It is arguably the world's last great wilderness, providing travelers with a unique opportunity to experience genuine pristine wildness. And it is arguably threatened due to climate change, providing an urgent mission for many to view this increasingly vulnerable ecosystem.

However, the risks, inherent in any travel, of bringing guests to a remote and fickle environment are magnified in Antarctica, because there are more ways to get into danger and fewer rescue resources for vessels in trouble. Over the last several years, safety has become an increasingly important component of any discussion on Antarctica.

The first vessel specifically built for the purpose of taking fare-paying passengers to Antarctica was the ice-strengthened *Lindblad Explorer* built in 1969. She paved the way for tourists to visit and enjoy the world's last pristine continent by means of "expedition cruising" — defined by the industry as cruising coupled with education as a major theme. By the late 1980s, four companies were conducting ship borne tourism to the Antarctic. By the 1991-92 season when IAATO (a member organization designed to advocate, promote and practice safe and environmentally responsible private-sector travel to Antarctica—now celebrating its 25th anniversary) was founded, approximately 6,400 tourists visited Antarctica. And the number of global annual visitors, based on IAATO's 2015-2016 estimate is nearly 40,000.

At a multi-nation conference on the Antarctic Treaty (originally signed in 1959, its 50th anniversary was celebrated in 2009), then Secretary of State Hillary Clinton called on all nations to adopt stricter limits on Antarctic tourism and to formalize IAATO policies. IAATO members currently subscribe to voluntary policies including limiting the number of guests allowable ashore at once, and limiting ships carrying more than 500 passengers to cruise-bys with no landings.

Despite Antarctica's remoteness and inherent wildness, it is unequivocally possible to safely voyage there, and to have an extraordinary experience—intimate, personal, exhilarating, life-changing. We have created this guide to help you make the informed decisions that will lead to the adventure of a lifetime.





Tourism to Antarctica is almost exclusively ship-based, so the following assumes ship travel. Here are the six most important questions to ask before you decide with whom to book your Antarctic adventure.

WHAT KIND OF SHIP IS BEST? 4-5 WHAT SAFETY FEATURES ARE VITAL? 6-9 Captain & crew experience Onboard technology WHAT IS THE TRAVEL OPERATOR'S EXPERIENCE? DO THEY OWN AND OPERATE THEIR SHIP? 12-17 Experience equals safety HOW ACTIVE WILL YOUR ANTARCTIC EXPERIENCE BE? 18-25 Tools for exploration **Expedition equipment Undersea** exploration Cooperation & coordination WHAT DOES THE TRAVEL OPERATOR OFFER IN TERMS OF STAFF AND ONBOARD EXPERTS? 26-27 WHAT IS THEIR ENVIRONMENTAL RECORD & 28-31 COMMITMENT TO CONSERVATION? Travel philanthropy

SUMMARY & USEFUL LINKS

32-33



WHAT KIND OF SHIP IS BEST?



he style of vessel you choose for your Antarctic adventure will define your expedition experience. The kinds of vessels currently voyaging to Antarctica are large cruise ships, icebreakers, polar adventure ships and fully-equipped expedition ships.


For maximum safety, and to have a more in-depth experience, choose a vessel with an icestrengthened hull.

National Geographic Explorer and National Geographic Orion are purpose-built expedition ships, the best-equipped expedition ships afloat. Their hulls have been strengthened so extensively that they have received the highest rating possible, short of an icebreaker classification.

Explorer is a 148-guest, newlyconverted ship whose design is informed by 50+ years of polar expedition experience. *Orion* is a 102-guest ship, built in Germany in 2003 and outfitted with the latest in seafaring technology to venture safely to the remote, icy regions of the planet.

These ships are able to easily and safely penetrate the softer, first-year ice that is common in the Antarctic, allowing their captains to perform the "magic" of "parking" them on the ice so guests can disembark. And they are tough enough to provide guests with the thrill of crushing through ice; and nimble enough to navigate safely through the bergy bits floating in Antarctic waters.

Right: Aboard the Explorer, the stern extension safeguards propellers and rudder from ice. In addition, Rolls-Royce stabilizers, retractable wings to help keep the ship steady in beam seas, were fitted into the hull. The Orion (below) is equipped with the latest technology including an ice-strengthened hull.





WHAT SAFETY FEATURES ARE VITAL?

n addition to the nature and inherent ice-worthiness of the ship, there are three important components to safety in Antarctica: captain, staff and crew experience, on-board technology, and lifesaving protocol and equipment.

In our review of the available literature, we found some of the ships enthusiastically entering Antarctic tourism touting "on-board physician" as a primary safety feature. While having a doctor aboard is undoubtedly important, there is far more to ensuring passenger safety in Antarctica. Here are some of the baseline criteria to use in evaluating your travel provider.

CAPTAIN AND CREW EXPERIENCE

Captains who have attained the necessary experience navigating polar waters are called icemasters. An icemaster is not only familiar with the unique wind, weather and current dynamics in polar waters, he or she is also intimately familiar with all the forms of ice and the unique challenges each form presents.

The captains of the Lindblad-National Geographic fleet have spent decades in the ice. Respectively, they have each navigated over 125 Antarctic expeditions, ensuring that they have the crucial knowledge we demand. And they are extraordinary mariners. For example, before Leif Skog, Lindblad VP of Marine Operations and Master of the *National Geographic Explorer*, became a captain in 1984, he worked as an officer on a variety of vessels including general cargo ships, LPG-gas tankers, a multi-purposed helium deep-diving support vessel and passenger ships carrying from 800 to 1,200 passengers.

Lifesaving Protocol and Equipment: National Geographic Explorer's and NG Orion's enclosed lifeboats (Explorer pictured left) are a combination of a rigid fiberglass shell and a small plastic or heavy duty canvas door to protect all occupants from the elements in case of having to abandon ship. Safety Drills beyond standards set by SOLAS (Safety of Life at Sea) include weekly damage control and testing of damage control equipment drills.

Veteran polar crew hand-picked and trained to act without hesitation in any severe condition. Stand-by Zodiac at all

times for immediate response. Physician on board.





What further qualifies our icemasters is our 50+ year heritage of record-keeping. Our captains have soundings and coastal map records going back to 1966 and the pioneering days of Lindblad Travel. In addition, our icemasters are not merely skilled maritime professionals, they have a profound love for the polar geographies, and are as adept as our naturalists at spotting wildlife. They dedicate their skills to ensuring that spontaneity remains our expedition hallmark. Their seasoned ships' officers are also polar veterans, handpicked and well-trained to act without hesitation in any severe condition.

Below: Exploring via Zodiac.






Captain Leif Skog, Lindblad VP of Marine Operations, has been a member of IAATO since 1998 and served as Chairman of the IAATO Marine Committee for five years, when he developed the safety and emergency procedures for all IAATO vessels. It ensures that all IAATO ships operating in the region keep in daily touch to form the initial response for any incident. This system was tested during a 2007 distressed vessel incident (by another travel operator) and resulted in several vessels, including National Geographic Endeavour, responding and arriving on the scene within a matter of hours.



ONBOARD TECHNOLOGY

All passenger ships plying Antarctic waters are equipped with a GMDSS (Global Maritime & Distress Safety System) emergency communication system and a satellite weather forecasting system. However, more technology is available that can be harnessed for greater travel safety. Knowing that the ship you're traveling on contains the latest technology further assures your peace of mind, as well as your safety.



To illustrate the point, look at the technology on National Geographic Explorer and National Geographic Orion:

√ Forward-scanning Sonar

National Geographic Explorer and NG Orion are two of the very few passenger ships fitted with this. While every ship has a depth sounder that measures the depth of the water directly beneath the ship, a depth sounder can't look forward and see upcoming obstacles. Our captains are able to continually scan several hundred feet ahead and see not only where uncharted obstacles (rocks, shoals or submerged ice) may be, but also what is the safest way around them. Because of its vital safety function, we've taken the lead in advising IAATO to mandate it for all ships.

✓ Double Weather Forecasting

We subscribe to two independent weather forecasting companies and receive real time satellite images of weather and ice conditions.

The Bon Voyage service provides predictions on wind, sea and swell, while our Wind Plot service uses a Gridded Binary forecasting system to accurately predict wind conditions every six hours at almost

any location on the Peninsula. Such detailed weather forecasting systems allow us to make better informed decisions—for safety and to drastically reduce cancelled landings due to poor weather.

✓ Ice Radar

Provides an adjustable, high definition picture using data from the ship's 3cm wavelength radar. By averaging the radar picture over a length of time, the ice radar processor filters out the scatter, resulting in a clearer image and reducing the likelihood of an unplanned ice encounter. Different sizes of ice and open leads are easily discerned in the radar, allowing the captain to better choose the safest routes through ice packs.

√Ice Light

A xenon bulb ice light, mounted on the mast, shines forward and brightly reflects ice. This equipment is useful at night and in heavier seas, when waves may prevent the radar, or an unaided eye, from picking up hazardous ice.

√GMDSS (Global Maritime & Distress Safety System)

Each ship is also equipped with five portable Iridium satellite phones, relying on 66 near polar-orbiting satellites for continuous coverage in Antarctica, including emergency communication on lifeboats. In addition, two EPIRBs (Emergency Positioning Indicating Radio Beacons) send out a coded distress signal giving position in the case of an incident; and two Search and Rescue Transponders are on board to aid in any search and recovery effort.

✓IAATO Emergency Response System

Developed by Captain Leif Skog, Master of *National Geographic Explorer*, it ensures that all IAATO ships in Antarctica keep in daily touch to form the initial response for any incident. Tested during a 2007 distressed vessel incident by another tour operator, it resulted in several ships, including *National Geographic Endeavour*, responding and arriving on the scene within a matter of hours.







WHAT IS THE TRAVEL OPERATOR'S EXPERIENCE? DO THEY OWN & OPERATE THEIR SHIP?

ow, more and more cruise lines have begun to add Antarctica to their itineraries. And many tour operators, accustomed to voyaging in "tamer" waters are leasing adventure ships to offer Antarctic voyages, too. Given the increasing number of reported ship mishaps in Antarctic waters, it is not hard to conclude too many guests and operators alike may be undertaking this too lightly.

While there are many committed, conscientious operators in Antarctica, literally no other company has the length of tenure, hands-on experience and expertise of Lindblad Expeditions. We own National Geographic Explorer and National Geographic Orion, not as a matter of fact but of faith. We believe that having ships you control, and a completely coordinated staff and crew is vital for safety reasons. But equally important, we believe it's vital for service reasons—to provide an

authentically adventurous and meaningful expedition experience. A cruise director employed by a leasing travel company coordinating with a captain and crew who work for a different owner simply cannot produce the teamwork that is the hallmark of our expeditions. The synergy that exists among our expedition team members—expedition leaders and their staff working with the captains, and their officers—fosters a community of service to the guest experience that is impossible to duplicate.



Joining forces in 2004, Lindblad Expeditions and National Geographic formed an alliance with the goal of "Inspiring people to explore and care about the planet."

Below: King penguins, South Georgia.



EXPERIENCE EQUALS SAFETY

On September 20, 1958, Lars-Eric Lindblad, considered by many to be the "father of eco-tourism," opened the doors to his new company, Lindblad Travel, in New York City.

As his company continued to grow, he searched for new places on the map. In 1966, Lindblad brought the first group of "citizen" explorers to Antarctica. He initially operated his pioneering Antarctic voyages with chartered vessels. However, within two years he decided to build his own ship—to run expeditions the way he wanted, and to exercise the level of control and

reliability he considered vital. The *Lindblad Explorer* was launched in 1969. With a reinforced hull that allowed it to penetrate the ice, she soon traveled further north and south than any passenger ship had ever ventured before.

Over the subsequent 50+ years since Lars-Eric's pioneering voyage, the collective polar intelligence of Lindblad Expeditions has grown exponentially through consecutive voyages. As a result, Lindblad knows Antarctica to a greater degree than any other company voyaging there.

We systematically continue the surveying practices Lars-Eric began in 1966. In recent years, we've continually recorded our tracks by satellite positioning and overlaid each position with the water depth our crew has measured at that spot to create "safe tracks," enabling us to return to exciting, off-the-beaten-path spots. And building on paper surveys dating back to the original Lindblad Explorer, we have accumulated considerable data on safe anchorages. We regularly share our newly acquired data with the British Hydrographic Agency.




After so many consistent years of surveying and recording, our officers have more data at their fingertips on the bridge than many government hydrographic agencies.

In 1996, the U.S. Geological Society recognized Lindblad's contribution to Antarctica by officially designating a section of Trinity Peninsula as "Lindblad Cove." Their letter stated that, "A noted conservationist, Mr. Lindblad operated the first cruise to Antarctica in 1966 and was a leader in the concept of expedition tourism as a means of environmental awareness."

Lars-Eric in the 1970s. Once common, dog teams were banned in the 1991 Environmental Protocol to the Antarctic Treaty.

Since Lars-Eric's day, we have remained committed to owning and operating our own expedition ships. Our pioneering history and years of experience, including having safely introduced thousands of exhilarated guests to the wonders of Antarctica, give us a profound advantage in providing guests with a genuinely exploratory experience.

NATIONAL GEOGRAPHIC MAGAZINE, AUGUST 1977



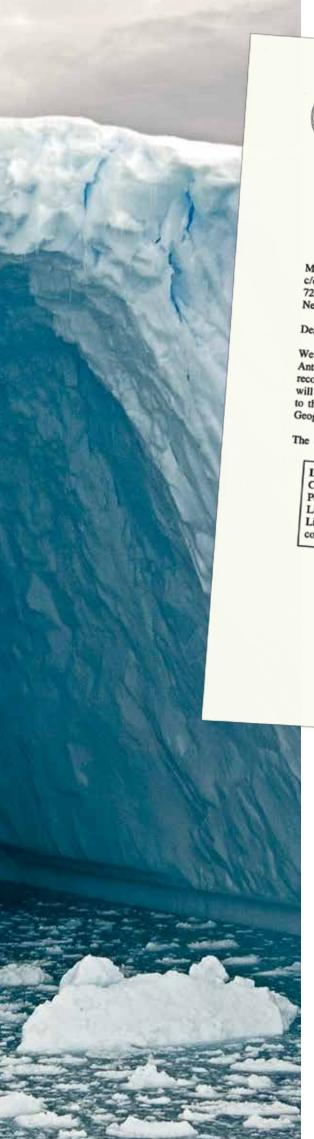
In 1977 I was working on staff for my father when we were hit twice by fierce storms with no warning. During one storm, the Expedition Leader and I were being hoisted up in a Zodiac after safely delivering guests to the ship in a force 12 wind. The Zodiac collapsed, dropping the Expedition Leader into the sea, and me onto the ship's deck. Since he had on a survival suit and was rescued within 5 minutes, his accident was not life-threatening. Had it been me, however, I wouldn't have survived, since I was improperly dressed for conditions, and sapped of energy. I

escaped with cuts and bruises. I never forgot that lesson, the slim margin for error in Antarctica, or the need for absolute standards to ensure safety. Our entire operation is based on lessons learned in 50-plus years of annual voyages. — Sven Lindblad



This 1977 NATIONAL GEOGRAPHIC article, with photographs by Des and Jen Bartlett, depicts the incident Sven Lindblad describes above.







UNITED STATES BOARD ON GEOGRAPHIC NAMES

In reply please use this address: U. S. Geological Survey 523 National Center Reston, Virginia 22092

July 12, 1996

Mr. Sven-Olof Lindblad c/o Special Expeditions Inc. 720 Fifth Avenue New York, New York 10019

Dear Mr. Lindblad:

We are pleased to inform you that the U.S. Board on Geographic Names approved the Antarctic geographic name Lindblad Cove at its March 28, 1996 meeting, following the recommendation of the Advisory Committee on Antarctic Names (ACAN). The name will be published in future editions of the Antarctic Gazetteer and will also be available to the public through the Nation's official repository of geographic names, the Geographic Names Information System (GNIS).

The descriptive entry for the decision reads as follows:

Lindblad Cove

Cove, 5 km wide, between Almond Point and Auster Point in Charcot Bay, Trinity Peninsula. Named by US-ACAN in 1995 in commemoration of Lars-Eric Lindblad (1927-94), pioneer in Antarctic tourism. A noted conservationist, Mr. Lindblad operated the first cruise to Antarctica in 1966 and was a leader in the concept of expedition tourism as a means of environmental awareness.

Sincerely yours

Roger L. Rayne Executive Secretary

U.S. Board on Geographic Names

In 1966 Lars-Eric Lindblad launched the first laymen expedition to Antarctica, at a time when explorers and scientists were the only visitors. For his efforts, he received honors accorded a polar explorer.





HOW ACTIVE WILL YOUR ANTARCTIC EXPERIENCE BE?

ntarctica is a place of extraordinary natural beauty. Someone traveling there on a 2,500-passenger megaship can enjoy some of the same scenery as guests aboard nimble expedition ships like *National Geographic Explorer* and *National Geographic Orion*. But much else would be lost. Because Antarctica is not mere scenery, it is a place to be experienced, an eco-system that delights upon closer inspection. It seems obvious that the experiences of a guest

mere scenery, it is a place to be experienced, an eco-system that delights upon closer inspection. It seems obvious that the experiences of a guest on the agile, 148-guest *Explorer* or 102-guest *Orion*, with the outdoors instantly accessible, and a guest on a huge cruise ship requiring elevators to reach viewing decks would be too different to compare. However, there are equally significant differences between an expedition with a genuine expedition company and other small ship operators.






Above: Guest on a ridge above the Weddell Sea.

Left: Exploring amid king penguins on South Georgia Island.

TOOLS FOR EXPLORATION

One could have a perfectly wonderful time in Antarctica seated in a deck chair with a pair of good binoculars. But we believe that genuine encounters with beauty, wildness and the seldom-seen are the difference between wonderful and extraordinary. *National Geographic Explorer* and *National Geographic Orion* travel with cool tools for that reason: to enable extraordinary experiences. Why settle, you should ask yourself, for seeing Antarctica from a window, or even on deck, when you can get out and explore. Inhabit the vastness. Hear the silence. Have up-close and personal encounters with penguins. Walk, hike, climb. Try a polar swim if you're inclined (and many are). Learn about the geology, the climate forces. And see beneath the sea.





Clockwise from upper right: Our innovative proprietary launch platform enables guests to kayak virtually anywhere; swift Zodiac deployment makes the most of exploration time. An explosion of gentoo penguins alongside makes this kayaking experience doubly extraordinary; guest draws near for the perfect shot of a lounging leopard seal.







EQUIPMENT

The following is a list of the equipment capable of transforming your experience of Antarctica from merely sightseeing to a life-enhancing, personal encounter with the wildlife, geology and fantastic varieties of ice in this astonishing eco-system.

Zodiacs and Zodiac deployment system

Zodiacs are key to your ability to get out and about on daily explorations, so the quality of your experience will suffer without the ability to make landfall and explore that Zodiacs provide. However, having Zodiacs is not enough—deployment is an important factor too—since waiting in line in the tender area is not adventure-enhancing. *National Geographic Explorer* carries a fleet of 13 Zodiacs; *National Geographic*

Orion carries a fleet of 11 Zodiacs. But more importantly, Explorer and Orion are designed for swift deployment. In fact, Zodiac deployment can begin even before the ship drops anchor. As a result, there is virtually no wait time in the tender area, and more time ashore engaged in activities. Our efficiently designed loading bay makes embarking and disembarking a Zodiac safe and simple for people of all fitness levels.

Kayaks

Lindblad Expeditions pioneered sea kayaking from expedition ships in polar waters, to provide guests with unprecedented opportunities for profoundly personal and exhilarating explorations in "penguin country." Considerable time and safety testing was involved in vetting the idea of polar kayaking, before we got the "green light" from our veteran captain and expedition leaders. Explorer carries a fleet of 36 virtually untippable double kayaks; the Orion carries 24 double kayaks. Not just a symbolic two or three, but enough so everyone can paddle. In addition to being innovative about "personal" polar exploration, we also invented an ingenious deployment protocol. The Lindblad engineering team designed and built a proprietary staging platform that allows us to deploy guests in kayaks in ideal locations again, without even waiting for the ship to drop anchor. While other travel companies have copied the kayaking idea, not all do it, so if a genuinely exploratory experience matters to you, check for this feature-and how swiftly they deploy to get you out exploring.

UNDERSEA EXPLORATION INSPIRED BY JACQUES COUSTEAU

Far from cold, gray and lifeless, the polar sea is vibrant, colorful and remarkably full of life. Inspired by Jacques Cousteau and allied with National Geographic, Lindblad Expeditions is the only company operating in Antarctica with an extensive undersea program. And our guests, sitting in the warmth of the ships' lounge can experience it in HD, thanks to the dauntless passion of our undersea specialists—unique members of our expedition team.

An undersea specialist dons nearly 200 pounds of gear, including an insulating dry-suit to go diving in the frigid waters. One of our divers has over 200 dives in the Antarctic, and one is believed to be the only person ever to have received dive training and certification in the Antarctic.

Using an HD camera, our specialist captures images—fish with anti-freeze in their blood, or swimming, plant-like crinoids—that fundamentally change the way guests view the ocean. Some of the animals they have encountered during our expeditions, like a large-scale worm discovered in the Weddell Sea, are so rare or unusual that even Antarctic biologists can't identify them.

In addition, each ship voyages with a Remotely Operated Vehicle (ROV) that can operate up to 1,000 feet below the surface, far below what any diver can reach. Often when Lindblad specialists deploy the ROV, it is filming areas no one has ever seen before.

Splash cams, or underwater cameras on a pole that can be operated from a Zodiac, are also used during expeditions to catch video of surface activity including krill or playful penguins.



















COOPERATION & COORDINATION

In most cases, a given ship's crew has a very limited impact on the experience of the average guest. On most cruise ships, a standard itinerary is set out well in advance, and the experience is not very different week to week, no matter which captain or cruise director is aboard.

On an expedition ship, however, the captain and expedition leader play a vital role in creating the entire experience. Their camaraderie and team spirit, as well as their knowledge and skill, play a big role in defining the number and nature of guest activities.

It is impossible to firmly plan an expedition to Antarctica months in advance, as varying ice and weather conditions make landings and activities dependent on hour-by-hour evaluations. We tailor each expedition to best suit the prevailing conditions. Flexibility means having the ability to change plans, not only when you have to, but when you want—to take advantage of unusual animal sightings or opportunistic ice conditions. Most often, it is the unplanned, unexpected wildlife encounters—a 40-ton humpback whale surfacing directly ahead of the ship, for instance—that leave guests most thrilled.

Our experience over time has given us the ability to deliver more ambitious and wide-ranging itineraries. Because we have been venturing ever deeper into the Weddell Sea on our November and December departures, our guests are increasingly having the amazing and rare experience of seeing emperor penguins, either alone or in a small group on the ice. While not guaranteed, it can be a lifetime experience.

Guests exploring by Zodiac have an extraordinary encounter with a spyhopping humpback whale.



WHAT DOES THE TRAVEL OPERATOR OFFER IN TERMS OF STAFF AND ONBOARD EXPERTS?

ost travel companies operating in Antarctica claim to have knowledgeable experts onboard. It can be hard therefore to determine how to choose—to assure yourself of the most authentic, engaging and informative experience.

One of the metrics you can use to judge your travel provider is the ratio of staff to guests. A small number of guides can mean both fixed assignment to a group, and/ or groups of more than ideal size.

Over the 50+ years of Lindblad Expeditions' history, our veteran staff, and the quality

companionship they provide, has earned us a reputation for superior expeditions. And now with the National Geographic alliance, there is no better team available anywhere.

From expedition leaders to naturalists, our staff is veteran, or gaining field experience under veteran mentorship. Some have been traveling to Antarctica for over 30 years, others for 20+ years, and most hold advanced degrees. On every voyage, the composition of the staff is chosen to ensure a diverse range of expertise from geology to history to marine mammals, giving as complete an educational base as possible. All our naturalists are able to establish context and answer questions in their specialty. Equally important,

they're available: we invest significantly in a large number of naturalists, to keep an excellent guest to staff ratio of 10:1, or better. Guests are not herded around

in large groups, but can gravitate naturally to the staffers they're most interested in, ask individual questions and pursue their own interests.

Thanks to our alliance with
National Geographic, we offer
unprecedented resources, as
well—from top-quality National
Geographic DVDs and programs
available for in-cabin viewing, to
the top-tier National Geographic
Photographers that accompany
every voyage. Whether you are a
point-and-shoot camera user, or an
advanced photographer, you'll have









Explorer and Orion's expedition staff include polar veterans as expedition leaders, plus a team of naturalists and various specialists: ornithologists, marine biologists, geologists, and more. A National Geographic photographer is on each voyage. And video chroniclers provide guests with a lasting digital record of their unique expedition.

unprecedented opportunities to get tips and on-site guidance from top pros—in the field where it counts.

And thanks to our Global
Perspectives guest speaker program
aboard *National Geographic Explorer*, you can count on the
company of varied, and invariably
interesting, fellow guest explorers.
For example, over the past seasons,
three former astronauts satisfied
their yearning to explore new

corners of the planet by voyaging to Antarctica with us. Our guests not only heard inside stories, they also got an inside view of the current and future space program.

Just as important as our staff's and guest experts' knowledge, however, is their individual and collective personalities. Passion and enthusiasm are endemic, and guests often comment how the staff seems just as excited as they

are over a pod of orcas hunting for seals on ice floes, or the antics of a penguin pecking at a boot. They are active participants in the guest's experience, personal guides and not just passive lecturers, and are always willing to engage, to continue the conversation with guests over a drink in the lounge, over dinner or on the bridge.

WHAT IS THEIR ENVIRONMENTAL RECORD & COMMITMENT TO CONSERVATION?

elebrating its 25th Anniversary, IAATO
(International Association of Antarctica
Tour Operators) was formed to develop,
adopt and implement operations standards
that mitigate potential environmental impacts. IAATO is

comprised of more than 100 respected travel companies from Argentina, Australia, Belgium, Canada, Chile, France, Germany, Italy, Japan, Netherlands, New Zealand, Norway, Sweden, United Kingdom, United States and the Overseas Territory-Falkland Islands (Islas Malvinas).

Many of IAATO's policies were developed by current Lindblad staff members. Senior Expedition Leader Tom Ritchie served on board the original *Lindblad Explorer* during Lars-Eric Lindblad's ownership, and due to his veteran status was the natural choice to author policies on human behavior and wildlife protection. Those policies, accepted without edit, became known as the "Lindblad Model," and are the policies all IAATO companies voluntarily follow.

Many of today's site specific guidelines, designed for sensitive areas where limitations needed to be established to protect wildlife colonies or historical sites, were written by Lindblad's VP Marine Operations and Master of *National Geographic Explorer*, Captain Leif Skog and Lindblad expedition staff. The head of the IAATO Marine Committee for five

years, Captain Skog developed the safety and emergency procedures for all IAATO vessels. Currently he and Lindblad Expedition Leader Lisa Kelley are Lindblad-National Geographic Representatives to IAATO; Captain Skog on the Marine Committee, and Lisa Kelley on the Field Operations Committee and the Education and Outreach Working Group. Lisa also serves as an IAATO Representative for the Antarctic Treaty Meeting, representing the Antarctic Tourism Community to the National Authorities.

In April 2009 at a multi-nation conference on the Antarctic Treaty, then Secretary of State Hillary Clinton called on all nations to adopt stricter limits on Antarctic tourism and to formalize the voluntary policies IAATO members currently follow, including limiting the number of guests ashore



at once, and limiting ships carrying more than 500 passengers to cruise-bys with no landings.

Lindblad Expeditions strongly supports the limitations of guest numbers ashore and vessel size, but is the only IAATO member calling for even greater restrictions, urging that ships larger than 500 passengers should not be allowed. We do not believe the risks have been reduced to an acceptable level, especially given the limited ability to rescue up to several thousand people simultaneously.









TRAVEL PHILANTHROPY

To encourage greater awareness and understanding of issues impacting the regions where we travel, Lindblad Expeditions-National Geographic—in conjunction with our guests—initiate and support innovative projects around the world. Our goal is simple: to positively impact the natural systems in the places we explore, and the human communities living nearby.

We believe responsible tourism can make a big difference in the places we travel, and share this belief with our guests, inviting them to join our efforts through the Lindblad Expeditions-National Geographic Fund (LEX-NG Fund). The Fund supports projects in the regions we travel focused on conservation, research, education, and community development. Together with our guests and partners, we have raised more than \$12 million since we started our conservation efforts in 1997.

We also engage guests in shipboard discussion on important environmental topics, and occasionally host shipboard forums on issues such as climate change. One of our most significant events was the Arctic Summit, offered in partnership with the Aspen Institute. To learn more and see who attended, check the Useful Links section on page 33.

In 2014, we made a bold 5-year commitment to the ocean. We pledged to donate funds raised aboard *National Geographic Explorer* and *National Geographic Orion* to National Geographic's Pristine Seas project. The LEX-NG Fund will donate at least \$500,000 annually through 2018.

Pristine Seas is exploring, surveying, and helping to protect the last wild places in the ocean. It is essential that we let the world know these places exist, are threatened, and deserve to be protected. Right now, less than 2% of the ocean is fully protected in marine reserves. Pristine Seas is working towards the international goal of fully protecting at least 10% of the ocean by 2020.

We worked with experts in National Geographic's Museum group to curate a shipboard photography exhibit featuring images donated by National Geographic photographers that dramatically illustrate the ocean as the heart of the planet, the human impact on marine life, and the need to protect the ocean.

Our efforts for responsible tourism have been recognized internationally. Lindblad Expeditions received the Tourism for Tomorrow Global Tourism Business Award, presented annually by the World Travel & Tourism Council and acknowledging "outstanding leadership as a global model for environmental stewardship."





Perfect reflection of a cape petrel.

SUMMARY

A voyage to Antarctica is one of the most exhilarating adventures the planet offers, and one of the most life-enhancing travel decisions any traveler can make.

This guide was created to nurture your dream of discovering Antarctica, by helping you understand what's involved so you can safely enjoy the adventure of a lifetime. We hope you found the information provided valuable, and that it serves you well in making your travel decision.

We believe that in any comparison between Lindblad-National Geographic and any other travel company operating in Antarctica, we will emerge the clear best choice. You simply cannot pick a better polar team, and if you place your confidence in us, we will provide you with an experience that will exceed your every expectation. We look forward to the prospect of sharing Antarctica with you.

USEFUL LINKS

- » To receive answers to questions or request a phone call from an expedition specialist at your convenience, email us at info@expeditions.com
- » For more information or to make a reservation, see your travel advisor or call our expedition specialists at 1.800.EXPEDITION (1-800-397-3348). Monday through Friday, 9am to 8pm (ET); Sat. and Sun, 10am to 5pm (ET).
- » To see a video tour of National Geographic Explorer, the flagship of our fleet, go to www.expeditions.com/ ngexplorer
- "To learn more about National

 Geographic Orion, the newest member

 of the Lindblad-National Geographic

 fleet, go to www.expeditions.com/ngorion
- » To review our Antarctica webinar session, go to the archive at www.expeditions.com/webinars

- » To view Antarctica videos, go to www.expeditions.com/antarcticavideo
- » To learn more about the Arctic Summit Lindblad hosted with National Geographic and the Aspen Institute, visit www.expeditions.com/climate_action
- » To learn more about the Pristine Seas project, see pristineseas.org
- » To read Daily Expedition Reports (DERs) from actual expeditions of past seasons, go to www.expeditions.com/der
- » To learn more about our heritage, our destinations, our commitment to responsible travel and travel philanthropy, and more, visit www.expeditions.com/conservation
- » To learn more about the Lindblad Expeditions and National Geographic alliance, go to www.expeditions.com/ partnership

WWW.EXPEDITIONS.COM

